\$50.00 Fee due at time of initial application



Official Use Only:
Permit #
Date received / Resubmission Date:

Zoning Permit Application

Complete <u>all</u> information or check N/A if not applicable; if other permits are applicable, they are due at the time of the zoning permit application, unless prior approval for later submission was provided by the Township.

<u>Your application will be denied by Township Permit Coordinator/Zoning Officer if incomplete</u>.

(If you are unclear on how to complete the application, please submit a zoning inquiry request to zoning@plainfieldtownship.org; include your name, property address and your specific question.)

Permit application/resubmission will be reviewed within 30 days of a complete submission per 27-802.1.D(1)

Additional Supplemental Permit Applications may be Required
(all forms and maps referenced are available at www.plainfieldtownship.org)

Check here if this is a resubmission:

Location Address: _____ Lot Size: acres **Parcel #:** -0626 Subdivision Name: _____ Lot #: ____ Proposed Project: **Zoning District and Overlays** (*circle all applicable for the location address*): (reference zoning map under Zoning Dept.: www.plainfieldtownship.org) FF HI I-BP VC SR GC GI Steep Slope overlay PR GC-50 SW Alluvial Soil overlay VR CI **BMC** Flood Hazard overlay Is the Project Site located in a Special Flood Hazard Area? (reference Flood Hazard map under Zoning Dept.): O Yes* O No *If Yes, the Plainfield Township Floodplain Permit Application is required. Is the Project Site located within a reserved area of the Plainfield Township Official Map? (reference Official map under Planning Dept.): O Yes* O No

* If Yes, additional restrictions and approvals may apply - explain and/or contact Zoning Dept..

CONTACT INFORMATION:

Applicant Name:
Address:
Phone Number:
Email:
Owner Name(s):
Address(es):
Phone Number(s):
Email(s):
Professional Contractor Name: (required only for all commercial applications & new residential dwelling) Plainfield Township Contractor's License #: CL
Plainfield Township Contractor's License #: _CL - Expiration Date:
☐ Check if application is enclosed / in process
Phone Number:
Email:
<u>Professional Engineer/Consultant Name:</u> (required if grading or drainage plan is required per code)
Address:
Phone Number:
Email

CHARACTERISTICS OF EXISTING PROPERTY:

What	is the Existing Established Principa	d (Primar)	<i>y</i>) P r	coperty Use(s)?:	
0	Residential		0	Business/Medical Office	
0	Commercial		0	Educational	
0	Industrial		0	Agricultural	
0	Recreational		0	Other	
Description of existing Principal-use:					
Is the	re an Existing Waterbody located on	n property	<u>y?:</u> ((Check all that apply)	
0	Wetland		0	Stormwater Culvert/Pipe	
0	Stream		0	N/A	
0	Stormwater swale		0	Other:	
0	Township owned State/PennDOT owned* (a copy of the associated PennDOT Hig Contact PennDOT to obtain a copy (Other:	(484) 541-1	•	•	
Type (of Sewage Disposal existing for prin	cipal-use:			
0	N/A				
0	Public				
0	Private: circle one: Septic Tank with f	ield OR	Но	olding Tank/Cesspool	
	Date last tank inspection/pump:			(requested for Act 537 compliance)	
Type (of Water Supply existing for princip	oal-use:			
0	N/A				
0	Public				
0	Private (Well, Cistern)				

Existing Approved Improvements/Accessory uses:

Further Description of Existing Property:

(Check all that apply, only count a structure once, provide # if more than one exists)

O Commercial Bldg. (#:_____) O Swimming Pool O Apartment/Rental (# of units: _____) O Shed (< 500 sq. ft) (#:____) O House/Dwelling (#:____) O Commercial Sign (#: _____) O Driveway/Access Drive (#: ____) O Agricultural Barn O Parking lot O No-impact Home-Based Business O Detached Garage (≥ 500 sq. ft) O Home Occupation O Pole Barn O Stormwater Culvert/Pipe O Patio (#:_____) O Stormwater Management BMP O Deck (#:____) O Other____ O Fence

**Ensure that the location and dimensions of all the above existing features are depicted on the Zoning Drawing **

CHARACTERISTICS OF PROPOSAL:

Propos	sed Use of Property and/or Proposed	Structure:	
0	Residential	0	Business/Medical Office
0	Commercial	0	Educational
0	Industrial	0	Agricultural
0	Recreational	0	Other
Descri	ption of Proposed-use and Structure:		
sediment	the following as applicable: building material tation controls, proposed stormwater managem provided)		* *
* = Build	sed Improvements to be permitted un ding permit application required; additional fe ding Plan required (Applicant must obtain eng (NOTE: Grading plan may be require	es due ineer to meet 2	7-412) – additional fees may apply
(Appl	ading and Drainage Plan required licant must obtain engineer to meet Ch. 23; add reway Permit required – additional fees due		
	Commercial Bldg./Units* ∞ (#:) Residential Dwelling* ∞	0	Ground Mounted Solar Panels* (NOTE: Roof-mounted Panels only require Building permitting)
	Residential Rental* (#:) Driveway/Access Drive ¥∞ (#:)	0	No-impact Home-Based Business (additional application required)
0	Parking Lot / addition* ∞	0	Home Occupation (if public interface*)
0	Building Addition*∞	0	Demolition (if utilities are present*)
0	Detached Garage/	0	Grading/earth disturbance (< 1 acre)
	Pole Barn* ($\geq 500 \text{ sq. ft}$)	0	Stream or Wetland impact, Culvert
	Patio (with roof*)		installation/adjustment ∞ (Support of coordination with PADEP required)
	Deck (if >30" off ground*)	0	Stormwater Management BMP
	Fence / Wall $(if > 4ft^*)$	Ü	Installation/Impact @
	In-ground Swimming Pool*∞	0	Timber Harvest
	Above-ground Swimming Pool*		(if > 12 trees cut per wooded acre; E&S plan required)
	Shed (< 500 sq. ft)		wooded acreage:ac.,
	Commercial Sign* (#:)		# trees to be cut:
	Agricultural Barn (must support approved Agricultural Principal-use)	0	Earth disturbance 1 acre or greater (Support of NPDES Permit required)
		0	Other

Proposed Dimensions: N/A:	Proposed Bedrooms/Bathrooms: N/A:		
Height:	Number of Proposed Bedrooms:		
Length:	Number of Proposed Bathrooms:		
-	Half: Full:		
Width:	1 un		
Type of Proposed Heating: N/A:	Septic System :		
□ No change □ Coal □ Gas/Propane □ Oil □ Electric □ Wood □ Other:	Proposed new system, impact within 10 ft., modification to existing system required to accommodate the proposal? O Yes* O No *If Yes, Sewage Enforcement Officer review may be required,		
Improvement Costs (required for commercial/ new homes only):	additional permitting may apply; contact Township SEO.		
Total Cost of Improvement:			
Commorcial/Multi	family properties only:		
Employees: Current # of Employees:	Parking: Current # of Off Street Parking Spaces:		
Proposed # of Employees:	Proposed # of Off Street Parking Spaces:		
Any Additional Information for the Zoning Office (i.e. Zoning relief granted/required (provide appeal #s for varia open permits on the property, existing non-conformities (registr	ances or special exceptions if already granted), status of existing		
NO	TE:		
Once a property reaches 10,000 sq. ft. of applicable impe			
For Offic	ial-use only		
Building Coverage Measurements:			
Current Building Coverage: sq. ft. + Prope	osed Building Coverage:sq. ft.		
Total Building Coverage: sq. ft.	1 v		
Impervious Coverage Measurements:			
Current Impervious Coverage:sq. ft. + Pro	anosed Impervious Coverage: sa ft		
	poseu impervious Coveragesq. ji.		
Total Impervious Coverage:sq. ft.			

Instructions for Zoning Drawing

Samples provided on next page

The following information is required to be provided on the Zoning Drawing (NOTE: All required zoning drawing information may be provided on a Grading or Drainage Plan if required in lieu of submitting a separate Zoning Drawing, however ensure that the title block includes "Zoning Drawing" as well)

- All Property Lines
 - Label front yard(s) and provide road name(s) (NOTE: your front yard extends the full width of the lot between the principal building and the front lot line or side street lot line (per 27-202). If your property fronts on more than one road, you may not have a side yard)
- Label and depict all existing features/structures, provide square footage
- Label and depict all proposed features/structures, provide proposed square footage
- Measurements in feet from each property line for all proposed structures
- Label and depict on-lot well and septic
 - Provide set-back measurements in feet from all proposed structures
 (minimum 10 ft. set-back is recommended to limit impacts, NOTE: the property owner is fully responsible for the function and maintenance of on-lot utilities)
- Label and depict on-lot Stormwater Management BMPs (Set-back measurements are required to be shown in ft. per 23-304.9.D; Township Engineer review of proposal will be required if the below set-backs cannot be met)
 - o 100 ft. setback from well,
 - o 10 ft. set-back if structure is proposed downslope of existing building/100 ft. set-back if structure is proposed upslope of existing building
 - o 50 ft. set-back from septic system
 - 100 ft from the property line unless documentation is provided to show that all setbacks from wells, foundations and septic drainfields on neighboring properties will be met.
- Measurement labels between features is encouraged
- If earth disturbance is proposed, an Erosion and Sedimentation (E&S) Control plan should be provided depicting Limit of Disturbance, proposed grading and controls to minimize accelerated erosion and sedimentation during construction
 - o E&S plan is required under the Township's State MS4 permit requirements
 - If assistance is required, first reference the E&S tab on the <u>www.northamptoncd.org</u>; if assistance is still needed, submit a zoning inquiry to the Zoning office or contact a professional engineer

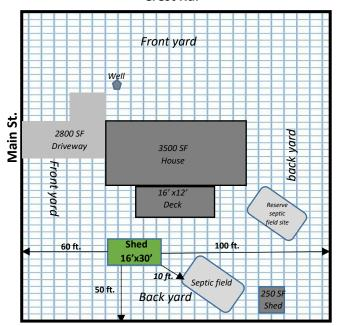
NOTE: The Zoning Office is **NOT** responsible for providing dimensions pertaining to the property location; if assistance is required, it is recommended to contact a professional land surveyor, landscape architect or engineer.

Zoning Officer may also be able to provide field assistance as schedule allows. Prior to application submission, please complete and submit a zoning inquiry to <u>zoning@plainfieldtownship.org</u> if you require assistance, form can be found of the Township's website under FORMS. NOTE: zoning inquiries are handled on first come, first serve basis during set office and field hours.

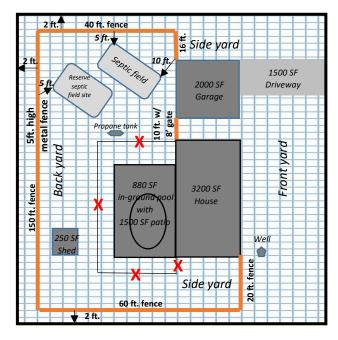
Daisy Dr

SAMPLE ZONING DRAWINGS

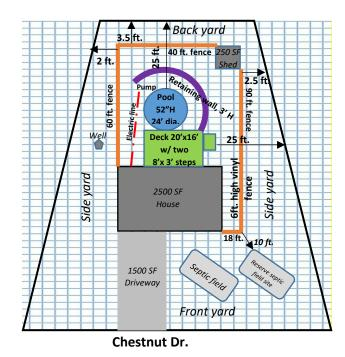
Crest Rd.



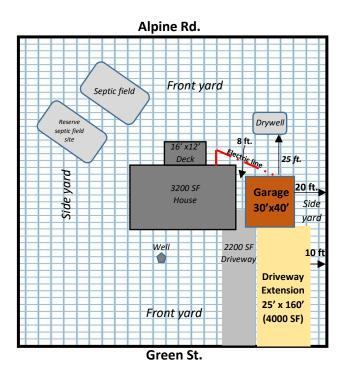
Proposed Second Shed



Proposed Fence and removal of existing fence




Proposed Above-ground pool with deck, wall & fence



Proposed Detached Garage with driveway expansion

ZONING DRAWING

(check here if provided on separate page ____)



Scale (optional): One Square = ____ft.

REMINDER: If additional permit applications are required, it is requested that all permit applications with applicable fees be provided with the initial zoning permit application to assist in permit coordination with Building Code Dept. (Keycodes).

If this is not possible please contact the Township to discuss prior to application submission; 610-759-6944, zoning@plainfieldtownship.org.

CERTIFICATIONS:

The Applicant hereby certifies that all information on this application is correct and the work will be completed in accordance with the "approved" plan and any additional approved building code requirements adopted by Plainfield Township, as applicable. The Property Owner and Applicant assumes the responsibility of locating all property lines, setback lines, easements, rights-of-way, flood areas, wetlands, steep slopes, etc. Issuance of a permit and approval of documents shall not be construed as authority to violate, cancel or set aside any provisions of the codes or ordinances in Plainfield Township or any other governing body. The Applicant certifies he/she understands all the applicable codes, ordinances and regulations and is responsible for all review costs incurred for the proposed project.

The Applicant hereby agrees that the Applicant will waive any claim for vested rights that is based on any information that the Applicant has supplied to Plainfield Township. If any of the information that the Applicant supplied to Plainfield Township is erroneous, whether it be intentional or unintentional, then the Applicant waives any claim that the applicant may have to continue to the work outlined in the building permit.

Application for a permit shall be made by the Property Owner or lessee of the building of structure, or Authorized Agent of either, or by the contractor employed in connection with the proposed work.

I hereby certify the Zoning Officer or the Zoning Officer's authorized representative shall have the authority to enter areas covered by such permit at any reasonable hour to enforce the provisions of the Plainfield Township Zoning Ordinance applicable to such permit.

I hereby certify that the proposed work is authorized by the Property Owner of record and that I have been authorized by the Property Owner to make this application as their Authorized Agent and we agree to conform to all applicable laws of this jurisdiction.

Date
-]

Print name of Owner